

NEW
YORK
STATEDepartment of
Environmental
Conservation

Navigating the New Freshwater Wetlands Regulations

6 NYCRR Part 664 – Freshwater Wetlands Jurisdiction and Classification


May 2, 2025

Overview

Freshwater Wetlands Statute

Regulated Activities General Permits

New JD Process



Exempt Activities





- Ordinary maintenance and repair of existing structures and improved areas
 - maintaining existing lawns and landscaped areas
 - resurfacing paved areas
- Seasonal installation and removal of docks
- Boating, fishing, and other outdoor recreation

Regulated Activities

- New construction of buildings, driveways, and accessory structures
- Clear cutting vegetation
- Excavation, dredging, and draining
- Installing and expanding new docks
- Applying pesticides/herbicides






Statutory Provisions

Freshwater Wetlands Act (Article 24)

- Jurisdiction no longer tied to maps
- Regulate wetlands and adjacent area
- Regulate larger wetlands >12.4 acres (>7.4 acres in 2028)
- Regulate smaller wetlands of "Unusual Importance"



Wetlands of Unusual Importance



- 1) Urban areas
- 2) Rare plants
- 3) Previously designated as a wetland of Unusual Local Importance (ULI)
- 4) Wetlands in floodways
- 5) Previously mapped
- 6) Habitat for essential behavior of
 - Endangered/threatened/special concern/species of greatest conservation need
- 7) Watershed with significant flooding
- 8) Productive vernal pools
- 9) Class I wetland
- 10) Regional or local significance
- 11) Significant for protecting state's water quality

Submergent Aquatic Vegetation

Jurisdictional Determinations (SOP Appendix A pg. 27)

- The ENTIRE Lake is not regulated
- Summary of waterbodies w/submerged aquatic vegetation regulated under Article 24, outside the Hudson River
- Making jurisdictional determinations staff will:
 - Consult the latest list.
 - Assess regulation under Article 24 based on submerged vegetation presence and area depth (less than six feet) with regulated wetland.
- Currently 12.4⁺ acres in size
- As of 2028 7.4⁺ acres in size



How Appendix A Came to Be

CONIFER

CONVERS

COPAKE L COSSAYU

CRANBER CREST VIE CROOKED

CRYSTAL L CRYSTAL L DEANS PC DENTON

DUCK LAK DUTCHES EAST BAY EAST PON ECHO LAK ELLIS PON EMADINE EVENS/ EV FAUN LAK FOREST G FOUR COI FRESH PO

FRESH PO

- Lakes of 12.4⁺ acres
- Lakes w/Previous Pesticide Application Permitting
- 199 Lakes on List
- NY ~6,000 Lakes

	×	Conservation			FOR DEC USE:	
	NEW YORK STA	STATE DEPARTMENT OF ENVIRONMENTAL CONSERVATION (N OF MATERIALS MANAGEMENT - BUREAU OF PESTICIDES			Application Number Water Body Name	
	MANAGEMENT				Date Received	
	AI FOR THE CONT	APPLICATION FOR A PERMIT TO USE A PESTICIDE ONTROL OF AN AQUATIC PEST - TITLE 6 NYCRR PART 327/328/329			Fee Receipt Number	
	http://www.dec.ny.gov/chemical/8530.html				Type of Application	
	SUBMIT THE AN				New Previous # NYCDEP/APA/Other	
	REFE					
	Name of Perr		I. PERMIT	APPLICANT INFORMA	ATION	
		/Association/Agency:				
	Name of Auth	horized Person signing of an Association/Orga	the Applica	ation:		
	Mailing Address					
	City:			State:	Zip Code:	
	1.0					
	Telephone Number:		Email:	We	bsite:	
	The Permit A	Applicant is a (check				
	Rinarian Own	her l	Lossoo	As	sociation of Riparian Owners:	
ODY NAME		COUNTY		Dw	Dwners/Lessees, a copy of the sticide application must be attached	
LAKE		GREENE				
SE LAKE		WESTCHESTER			MATION	
LAKE		COLUMBIA				
JNA LAKE		WASHINGTON			Contact:	
RRY POND		SULLIVAN				
EW LAKE		ORANGE			Email:	
D LAKE		RENSSELAER				
LAKE		OTSEGO			ertified in Category 11 (Aerial) did the	
AKE		RENSSELAER			plicator make pesticide recommendations?	
OND		CORTLAND				
KE		DUTCHESS			Telephone	
KE		CAYUGA			Number:	
S LAKE		DUTCHESS			1	
		WAYNE				
ND		SULLIVAN				
KE		SULLIVAN				
ND		DUTCHESS				
E POND		DUTCHESS				
VANS LAKE		SULLIVAN				
KE		WYOMING				
GLEN LAKE		SULLIVAN				
DRNER ROAD POND		COLUMBIA				
OND (SHELTER ISLAND)		SUFFOLK				
OND (EAST HAMPTON)		SUFFOLK			ISERVATION	

AQV (1/2022)

10

FOR DEC USE

Freshwater Wetlands Permitting

Procedural Categories

Categories in permitting regulations (Part 663)

- E = Exempt
- P(C) = Permit Required (usually compatible)
- P(N) = Permit Required (usually incompatible)
- P(X) = Permit Required (incompatible)

Permitting

- Regulate wetland and 100-foot adjacent area
- ~1,300 freshwater wetlands permit applications
- Permits can be issued for all procedural categories
- Permit hearings are exceedingly rare
- Decisions depend on details of the site, the wetlands, and the proposal


Permit Issuance Standards

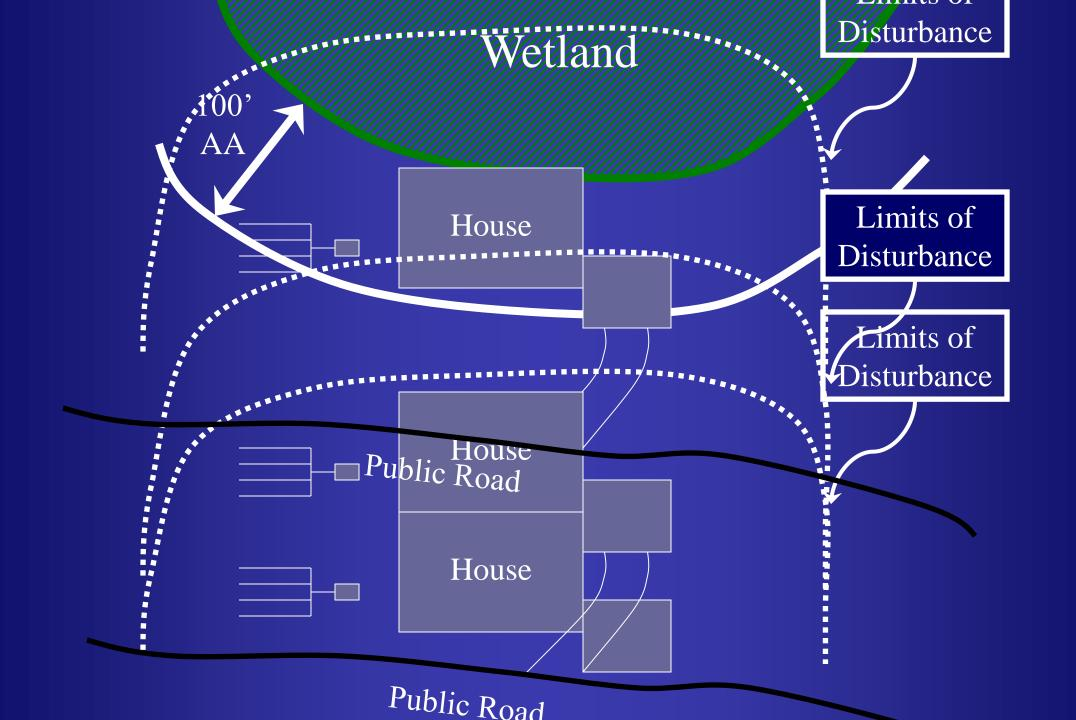
3 Step Permit Review Process

Avoid

Minimize

Mitigate





At the End of the Day

 Need to consider project impacts on wetland functions and benefits...

For unavoidable impacts, mitigation may be required....

 Any unmitigated impacts are then assessed in relation to economic and social need.

General Permits

General Permit Public Comments Under Review

- The Community-Scale Solar Energy Installations GP (GP-0-25-004)
- Electric Utility Right of Way Maintenance and Repair General Permit (GP-0-25-005)
- Housing Development GP (GP-0-25-006)
- Lake Shorelines Freshwater Wetlands General Permit (GP-0-25-007)
- Management of Invasive Species (GP-0-25-008) Modification of Management of Invasive Species General Permit (GP-0-25-008)
- Natural Gas Utility Right of Way Maintenance General Permit (GP-0-25-009)



General Permit Public Comments Under Review

- Lakes and Shorelines GP (GP-0-25-007):
 - Shoreline erosion protections,
 - repair and replacement of existing functional shoreline protection,
 - in kind replacement or repair of boat or access ramps,
 - installation of new single lane boat/access ramps,
 - repair and replacement of existing functional boat houses, docks, platforms, or similar over water structures,
 - installation of new residential docking facility,
 - · demolition of existing structures and removal of structural fill,
 - maintenance dredging of existing residential dockages,
 - new navigational dredging,
 - installation of dry fire hydrants, water intake lines, or beach well.



General Permit Public Comments Under Review

Management of Invasive Species (GP-0-25-008).

- Management of invasive and nuisance species by various methods such as
 - hand harvesting,
 - suction harvesting,
 - aquatic pesticides,
 - benthic barriers,
 - mechanical harvesting and cutting.



Jurisdictional Determination(JD) Process

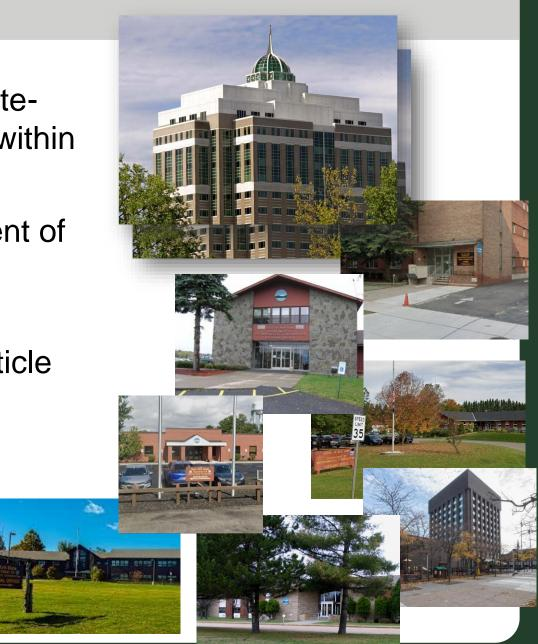
NEW JD Process (664.8)

Step 1 – Parcel JD: Determine if there are statejurisdictional wetlands and/or adjacent areas within the parcel or property boundaries.

Step 2 – Wetland Delineation: Determine extent of wetlands and adjacent areas on the parcel or property

Step 3 – Determine if a project requires an Article 24 Permit (Project JD)







"It is a rough road that leads to the heights of greatness."

– Lucius Annaeus Seneca

Thank You!

Krista Spohr Freshwater Wetlands Outreach Coordinator New York State Department of Environmental Conservation

Krista.spohr@dec.ny.gov

Connect with us: Facebook: <u>www.facebook.com/NYSDEC</u> X: <u>New York State Dept. of Environmental</u> <u>Conservation (@NYSDEC) / X</u> Instagram: <u>@nydec</u>

