Otisco Lake:

Furthest East of the 11 Finger Lakes



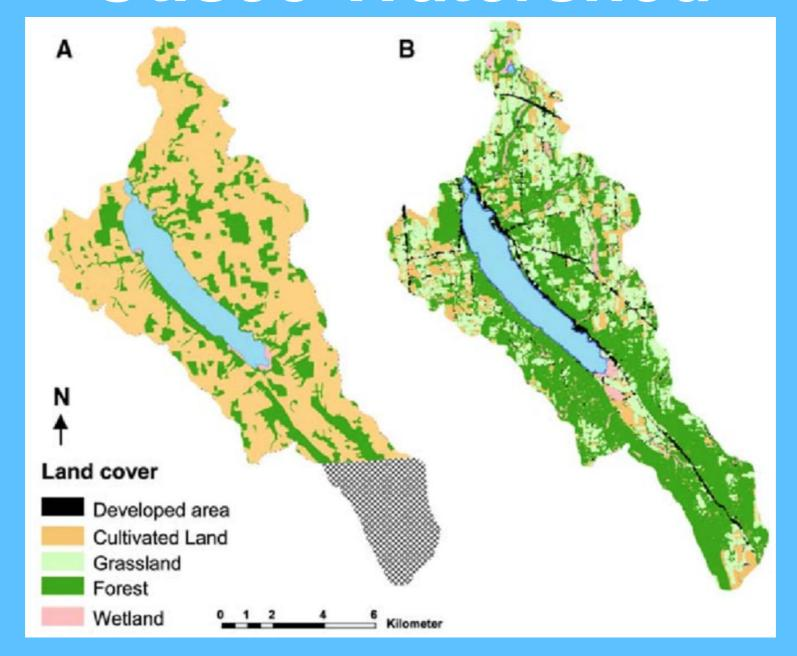
Basic Information

Watershed: 38.7 square miles

Lake: 6.241 Miles Length
.75 Miles max width
33.00 Feet mean depth
22.00 Billion gallons

Otisco Lake has the fourth smallest surface area and third smallest volume of the Finger Lakes.

Otisco Watershed



Agriculture: 42% 7 Towns in Watershed



WATER SOURCES FOR TOWNS & VILLAGES SERVED

TOWNS / CITIES:	WATER SOURCE:
CAMILLUS	OTISCO
CICERO	OTISCO / ONTARIO
CLAY	OTISCO / ONTARIO
DEWITT	OTISCO / ONTARIO / SKANEATELES
ELBRIDGE	OTISCO
GEDDES	OTISCO / ONTARIO / SKANEATELES
LAFAYETTE	ONTARIO
LYSANDER	OTISCO / ONTARIO
MANLIUS	ONTARIO / SKYRIDGE WELLS
MARCELLUS	OTISCO
ONONDAGA	OTISCO / SKANEATELES
OTISCO	OTISCO
POMPEY	ONTARIO
SALINA	OTISCO / ONTARIO
SKANEATELES	OTISCO
SPAFFORD	OTISCO

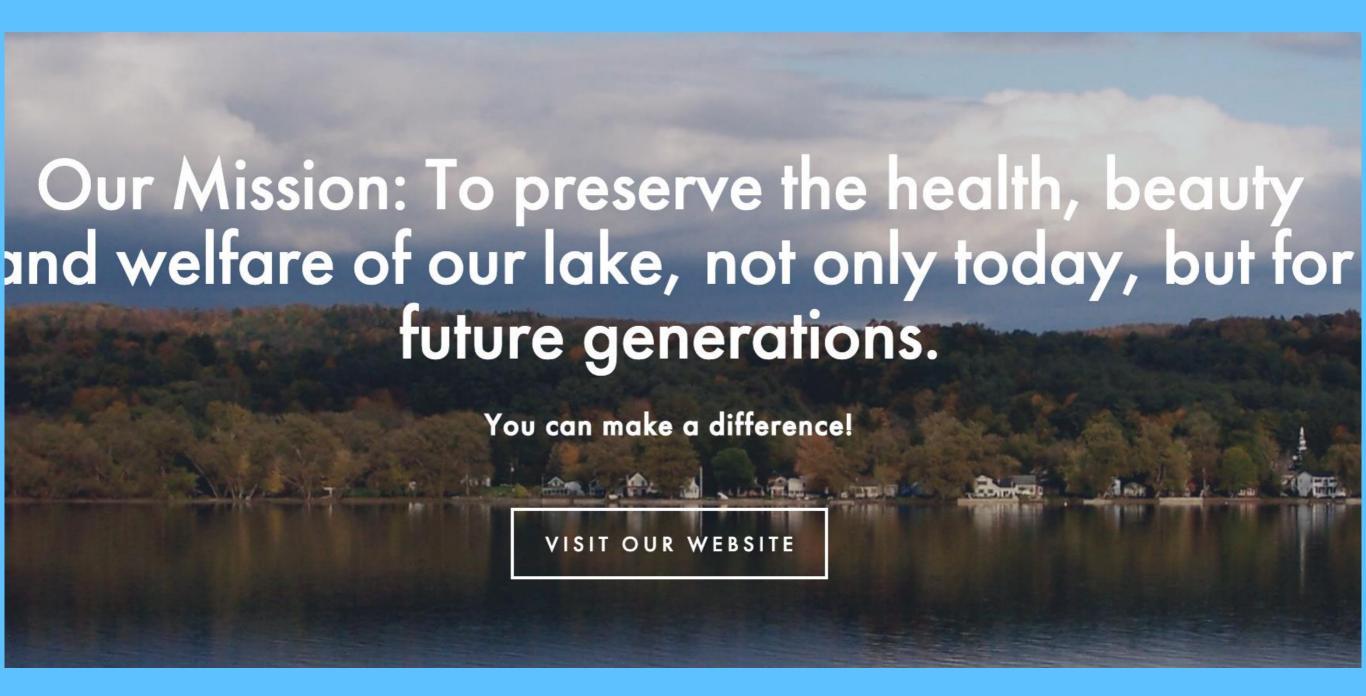
OTISCO / ONTARIO***

SYRACUSE

VILLAGES:

BALDWINSVILLE
CAMILLUS
E. SYRACUSE
FAYETTEVILLE
LIVERPOOL
MANLIUS
MARCELLUS
MINOA
N. SYRACUSE
SOLVAY

Otisco Lake Preservation Association (OLPA)



OLPA Structure

- -5 Board Members
- -set of bylaws

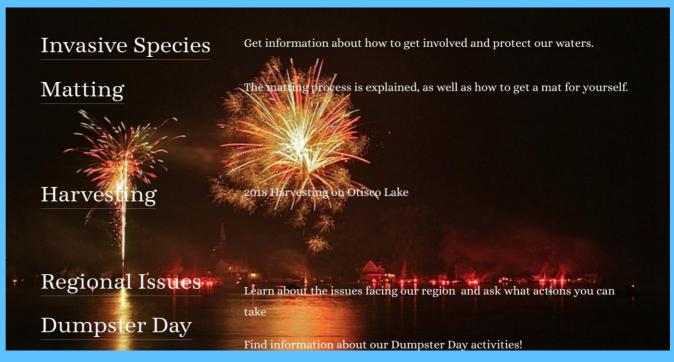
Meetings:

-Strategy meeting with OCWA and



- Onondaga County Soil & Water March
- -Monthly meetings May through November
- -Annual Meeting July

Otisco Lake Preservation Association website:



OLPA Newsletter:



Our Board President

Tim Creamer

Vice President Jillian Ryan

Vice President Jennifer Griffin

The rain of this summer has produced something we're not used ing. to this time of year. Green!! Driving on route 173 to work reminds me of driving in Ireland where there is greenery overwhelming the road at every turn. The problem is not only has the green overwhelmed the land but it has also overwhelmed the water. The weed situation this year is as dramatic as many of us have

er has been out twice nicking un

work in getting the ball roll-

There's a broader picture here. In his talk Mike spoke will be. about the county legislature's hesitancy to get involved with helping lake with all the money that they spent at Onondaga lemma, are we just a lake?

seen for many years. The harvest- In reality, we are beyond a

er we have action to protect the water, as our mission statement alludes to, the better off future generations

done and look to discover exneed to look at spreading the word on what we are. We need to make sure in the end that regionally people understand how important our lake is to their health & wellbeing.



OLPA Reference

Community Participation



Key Issues handled by OLPA ...





Water Chestnut pull with Finger Lakes Institute



Earth Day Clean Up





Annual 5K run/2 mile walk
Fundraising and
Community





Placemats

Otisco Lake
Watershed
Waterships!!
Scholarships!!





JUNIOR/SENIOR HIGH SCHOOL

Onondaga Central School District



Examples of Key Issueshandled with Partners:



DEC - AIS


Citizens Statewide Lake Assessment Program (CSLAP)



FLI-Lake Stewards

NYSFOLA

...and many more....

















Onondaga County Soil & Water Conservation District







Key Issues Today

\$\$\$ (Always!!) Working on and Obtaining Grants -

-2017-2019: Early Detection and Rapid Response to Invasive Species

-Two currently in application wait phase

AIS & Vegetation: Harvesting - hiring and managing

Mat program - free loan

Lake Stewards and Education

- -Webcams on lake; creation of calendar with upcoming drone photos
- -Wash station for new DEC boat launch
- -Settling basins for run off (this years Annual Meeting topic)

Cautionary Tales

- Enthusiasm and Passion

- Singular Focus

- \$\$\$ Respect

References:

Otisco Lake Watershed Management Plan (2014)

https://www.researchgate.net/figure/Location-map-of-Otisco-Lake-and-the-coring-sites fig1 225486523

https://www.ocwa.org

http://www.ongov.net/health/env/documents/OTISCO-MANAGEMENT-PLAN2013MAY20.pdf

https://www.otiscolakepreservation.org/

https://en.wikipedia.org/wiki/Otisco_Lake

THANK YOU

???

CONTACT: margiecreamer@gmail.com

or

OLPA website contact page:
Otisco Lake Preservation.org